

HAMILTON COUNTY

SR-317 (Bonny Oaks Drive) Widening From Adamson Circle to West of Bonnyshire Drive

April 12, 2018

Robert Rodgers - C.E. Manager 2 TDOT Region 2 Project Development

MEETING PURPOSE

- To provide the public with up-to-date information on the proposed project.
- To display the ROW Plans for SR-17 (Bonny Oaks Drive) from near Adamson Circle to West of Bonnyshire Dr.
- To solicit comments and concerns from the public regarding this project.

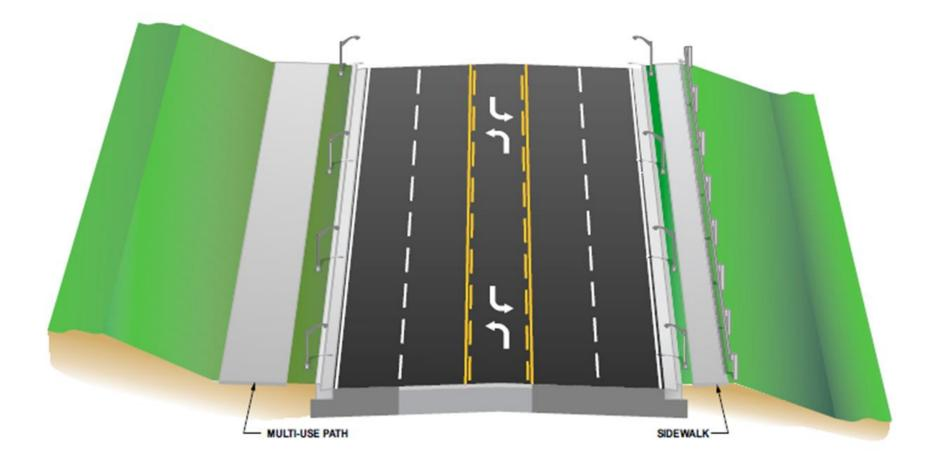


PROJECT PURPOSE

- To create a consistent five lane roadway along Bonny Oaks Drive.
- To provide additional lanes for safe traffic operations.
- Improve major Intersections along Bonny Oaks Drive.
- To improve the connectivity between I-75 and SR 153.



DESIGN TEMPLATE





SR 317 TYPICAL SECTION



SR-317 (Bonny Oaks Drive) CORRIDOR



TN TDOT Department of Transportation

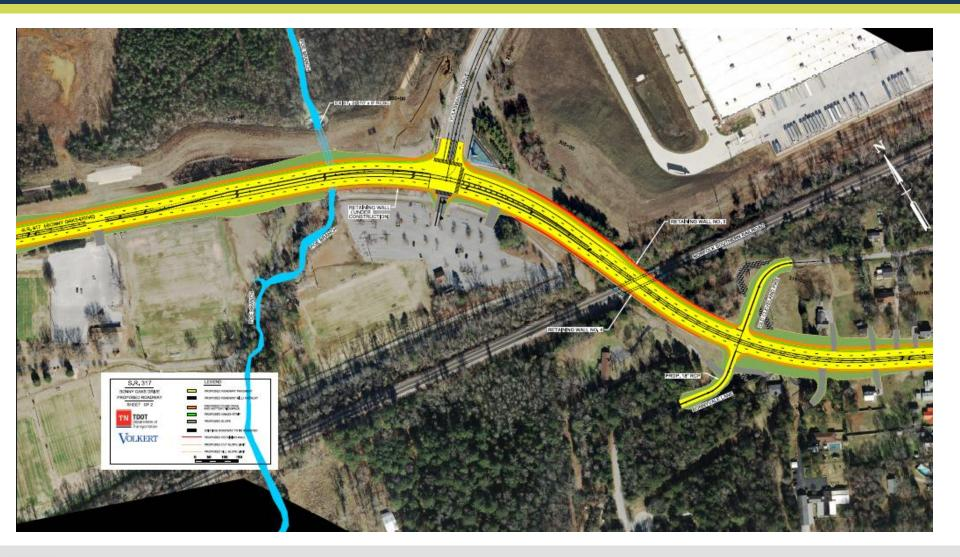
PROJECT BEGINNING











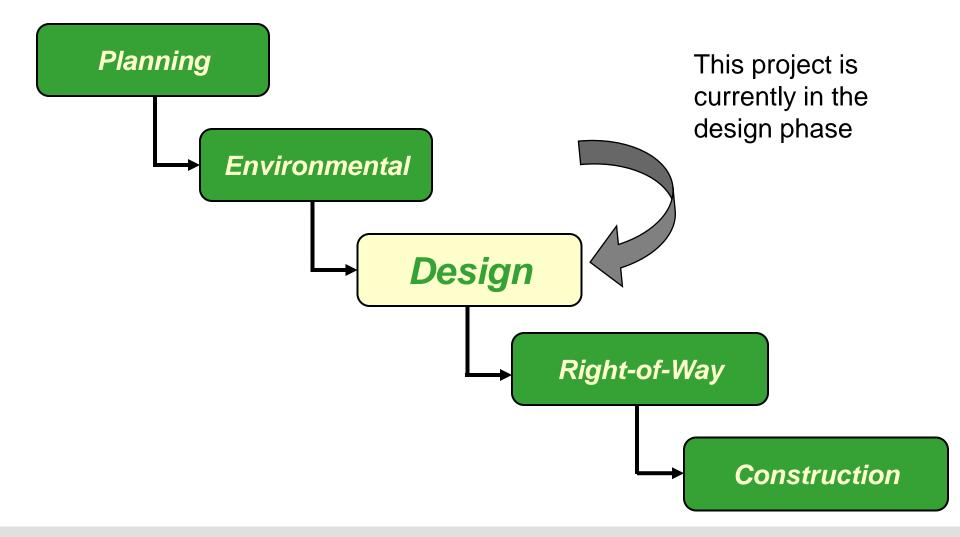


PROJECT END





PROJECT DEVELOPMENT PROCESS





Representatives from TDOT are present to answer your questions regarding:

- General project limits
- Major design elements



What you can do to help us get your input:

- Oral Comments Court Reporter
- Written Comments Comment Cards
- Mail-in Comments (Within 21 days)



Please note that the plans you are viewing tonight are Subject to change



Thank you for your attendance and participation in the

HAMILTON COUNTY

SR-317 (Bonny Oaks Drive) Widening From near Adamson Circle to West of Bonnyshire Dr.

Public Meeting

